VILLAGE OF NEW GLARUS PLAN COMMISSION MEETING AGENDA **Village Hall Board Room** 319 2nd St.

1/24/2024

6:00 PM

REGULAR MEETING

- 1. Call to Order
- 2. Approval of Agenda
- 3. Approval of Minutes –November 15, 2023
- 4. Consideration/Discussion: Application for Land Division by Certified Survey Map (CSM), County Road W, Parcel 2316106380000
- 5. Set next meeting date for Wednesday, February 21 at 6:00 PM
- 6. Adjournment

Roger Truttmann, Chair Village Plan Commission

POSTED:

N.G. Village Hall 1/19/24 N.G. Post Office 1/19/24 Bank of New Glarus 1/19/24

Kelsey A. Jenson, Clerk

PURSUANT TO APPLICABLE LAW, NOTICE IS HEREBY GIVEN THAT A QUORUM OR A MAJORITY OF THE NEW GLARUS VILLAGE BOARD TRUSTEES MAY ATTEND THIS MEETING. INFORMATION PRESENTED AT THIS MEETING MAY HELP FORM THE RATIONALE BEHIND FUTURE ACTIONS THAT MAY BE TAKEN BY THE NEW GLARUS VILLAGE BOARD.

PERSONS REQUIRING ADDITIONAL SERVICES TO PARTICIPATE IN A PUBLIC MEETING MAY CONTACT THE VILLAGE CLERK FOR ASSISTANCE AT 527-2510

VILLAGE OF NEW GLARUS PLAN COMMISSION MEETING MINUTES

Village Hall Board Room 319 2nd Street November 15, 2023 6:00 PM

<u>REGULAR MEETING CALL TO ORDER</u>: Chair Roger Truttman, called regular meeting to order at 6:01 p.m.

PRESENT: Roger Truttmann, Bekah Stauffacher, Beth Alderman, Chuck Phillipson, Suzi Janowiak, Tara Wilde

ALSO PRESENT: Lauren Freeman (Village Administrator), Todd Hesse, Gary Steinmetz

<u>APPROVAL OF AGENDA</u>: Motion by Chuck Phillipson, seconded by Tara Wilde. Motioned carried unanimously 6-0.

<u>APPROVAL OF MINUTES FROM 10.25.23:</u> Motion by Suzi with spelling correction, seconded by Beth Alderman. Motioned carried unanimously 6-0.

CONSIDERATION/DISCUSSION: APPLICATION FOR LAND DIVISION BY CERTIFIED SURVEY MAP (CSM), 1401 STATE HWY 69:

Motion by Chuck Phillipson to approve application, seconded by Beth Alderman. Motion carried unanimously 6-0.

The next Plan Commission meeting will be Wednesday, December 20 at 6:00 PM.

ADJOURN: The meeting was adjourned at 6:12 p.m.

Lauren Freeman
 Village Administrator

PERMIT FEE:
PERMIT NO.:

VILLAGE OF NEW GLARUS APPLICATION FOR LAND DIVISION OR CONSOLIDATION BY CERTIFIED SURVEY MAP [C\$\$M\$]

TODAY'S DATE: 1/18/2

APPLICANT NAME: VILLAGE OF NEW GLAVUS / SUGAR FIVER VIEW LLC
TELEPHONE:
SITE ADDRESS: Paral #2310100380000
DESCRIPTION OF SITE BY LOT, BLOCK AND RECORDED SUBDIVISION OR BY METES & BOUNDS: Part of the NW 14 and SW 14 of the SW W of SCHOOL IS and WAR of the
RESENT ZONING OF SITE: A-TOWA 33 CAIL THE TOWN SHIP I NOWN, FUNGE TE AST, WHACH
NOTICE TO APPLICANT: CALLA CO WISLONSIA

ATTACH FIFTEEN (15) COPIES OF CERTIFIED SURVEY MAP PREPARED BY REGISTERED SURVEYOR SHOWING ALL THE INFORMATION REQUIRED FOR A

BUILDING PERMIT AND EXISTING AND PROPOSED LANDSCAPING.

ATTACH PLOT MAP TO SHOW LOCATION OF CSM.

ATTACH COMPLETED ENVIRONMENTAL ASSESSMENT CHECKLIST.

Applicant Signature

Municipal Ordinance § 265-14 Rev. 9/2003 Clerk.forms.land div csm.doc

VILLAGE OF NEW GLARUS ENVIRONMENTAL ASSESSMENT CHECKLIST FOR SUBDIVISIONS AND LAND DIVISIONS BY CERTIFIED SURVEY

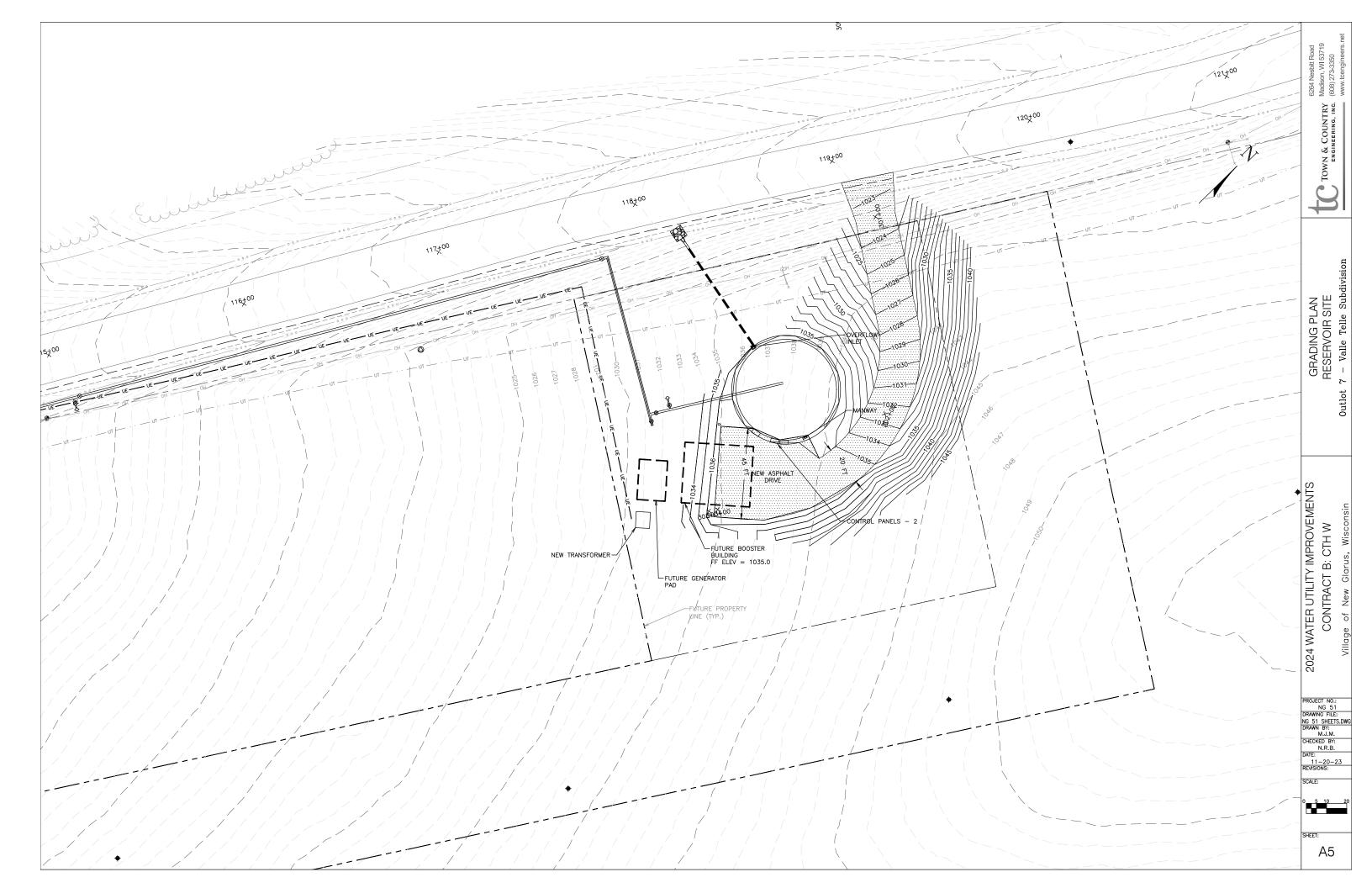
Project Name: New Water Reservoir
Applicant's Name: Village of New Glarus

All "Yes" answers must be explained in detail by attaching maps and supportive doc describing the impacts of the proposed development/land division.	umentation	1
LAND RESOURCES Does the project site involve any of the following: (If "yes", how does the developer propose to address the matter?)		
	Yes	No
Changes in relief and drainage patterns? If yes, attach two (2) copies of:	.X.	
☐ A topographic map showing, at a minimum, two (2) foot contour intervals.		
A floodplain? If yes, attach two (2) copies of:		
☐ A typical stream valley cross-section showing 1) the channel of the stream; 2) the 100-year floodplains limits and 3) floodway limits.[if officially adopted] of each side of the channel; AND		X
☐ A cross-section of the area to be developed		
An area of soil instability - greater than 20% slope and/or organic soils, peats, or mucks at or near the surface?		Х
Prime agricultural land (Class I, II, or III soils)?		Х
Wetlands and mapped environmental corridors?		Х
Unique physical features or wildlife habitat?		Х
WATER RESOURCES Does the proposed project involve any of the following:		
Location within the area traversed by a navigable stream or dry run?		Х
HUMAN AND SCIENTIFIC INTEREST Does the project site involve any of the following:		
An area of archeological or geological interest?		Х
An area of historical interest?		Х
An area of buildings or monuments with unique architecture?		Х
Unique, uncommon, or rare plant or animal habitats?		х
Mature native tree species?		Х
W:\Cierk\Forms_Applications\Environmental Assessment Checklist	+	' Page 1

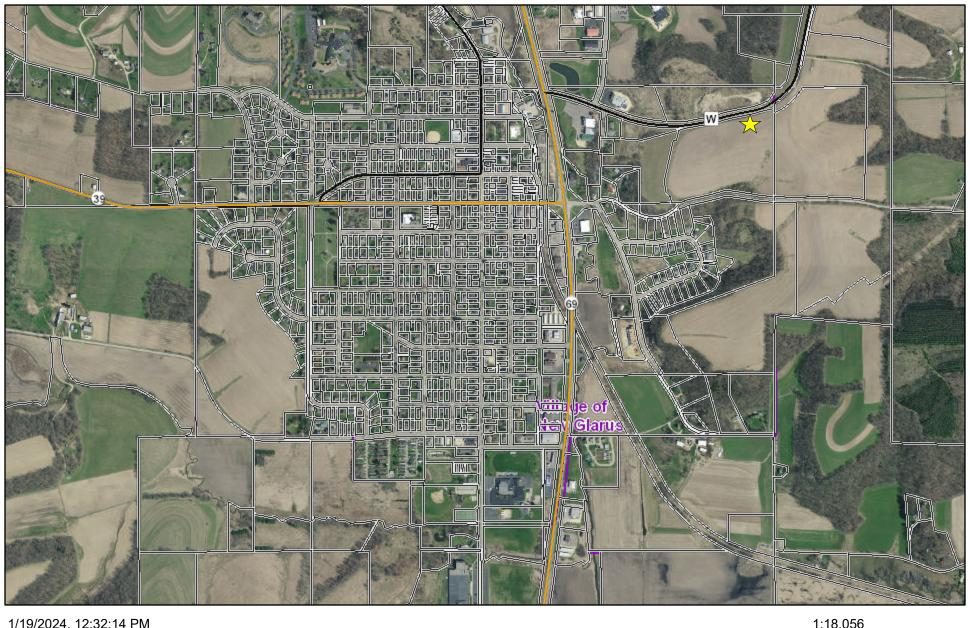
ENERGY, TRANSPORTATION AND COMMUNICATIONS		
Does the development encompass any future street appearing on the Village of New Glarus Official Map?		х
Is the development traversed by an existing or planned utility corridor (gas, electricity, water, sewer interceptor, communications, storm sewer)?		x
VILLAGE PLANNING		
Is the development consistent with the Village Master Plan and other adopted planning documents?	x	
Please provide any other relevant information below:		

1/22/24	Lauren Freeman, Village Administrator
Date	Applicant Signature

Rev. 7/2011

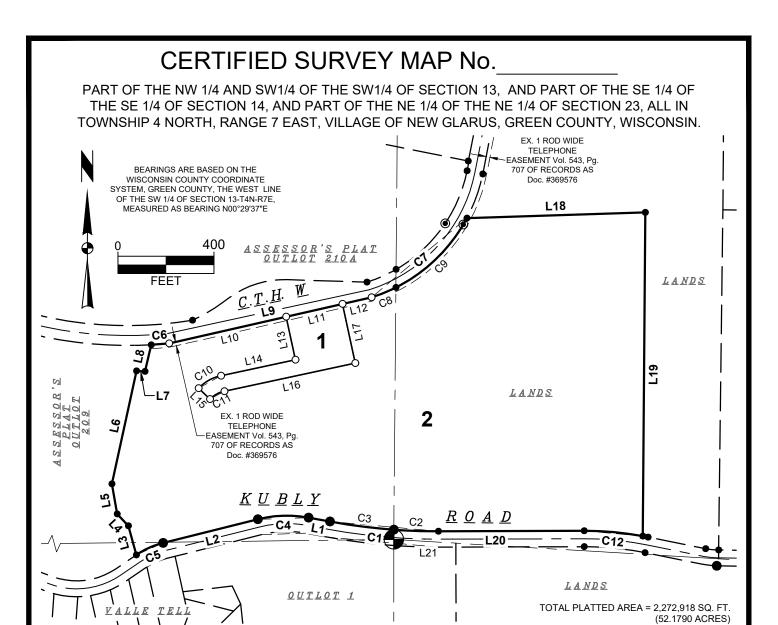


Village of New Glarus





Esri, NASA, NGA, USGS, FEMA, Esri Community Maps Contributors, Esri, TomTom, Garmin, SafeGraph, GeoTechnologies, Inc, METI/NASA, USGS,



	LINE TABL	E		LINE TABL	E
LINE#	BEARING	DIST.	LINE #	BEARING	DIST.
L1	N79°39'14"W	90.39'	L9	N77°11'02"E	865.08'
	(S78°55'20"E)		L10	N77°11'02"E	500.14'
L2	S75°56'26"W (N76°40'20"E)	407.02'	L11	N77°11'02"E	240.64'
L3	N15°13'26"W (S15°10'41"E)	125.83' (125.89')	L12	N77°11'02"E	124.31'
	(S14°28'40"E)	(125.89)	L13	S12°07'13"E	183.32'
L4	N43°26'10"W (S43°23'33"E)	68.09'	L14	S77°52'47"W	317.02'
	(S42°41'32"E)		L15	S46°01'32"E	66.00'
L5	N09°55'14"W (S09°55'51"E)	127.12' (127.05')	L16	N77°52'47"E	557.64'
	(S09°13'50"E)	(121.00)	L17	N12°07'13"W	252.24'
L6	N12°16'43"E (S12°16'53"W) (S12°58'54"W)	481.65' (481.63')	L18	N88°08'44"E (S88°08'46"W) (S88°50'44"W)	743.49' (743.37')
L7	S86°48'18"E (N86°40"20"E) (N85°58'19"W)	35.78' (35.68')	L19	S00°26'24"W (N00°26'20"E) (N01°07'13"E)	1348.26' (1348.21')
L8	N12°59'04"E (S12°56'25"W)	113.60' (113.71')	L20	S89°50'04"W	606.96'
	(S13°38'26"W)	(110.11)	L21	N00°29'37"E	40.55'

	CURVE TABLE				
CURVE#	Δ	RADIUS	ARC LENGTH	CHORD BEARING	CHORD LENGTH
C1	10°33'29"	2467.00'	454.60'	N84°51'03"W	453.96'
C2	4°19'06"	2467.00'	185.94'	S87°58'15"E	185.89'
C3	6°14'23" (6°14'17")	2467.00'	268.66' (268.60')	S82°41'30"E (S82°02'28.5"E)	268.53' (268.46')
C4	24°24'19" (24°24'19")	500.00'	212.98'	\$88°08'36"W (N88°52'29.5"W)	211.37'
C5	20°04'40" (20°04'06")	350.00'	122.65' (122.66')	S65°54'07"W (N66°37'57"E)	122.02' (122.03')
C6	2°30'34"	1711.25'	74.95'	N85°28'41"E	74.94'
C7	44°34'40"	680.00'	529.06'	N50°18'08"E	515.81'
C8	9°12'55"	680.00'	109.37'	N67°59'00"E	109.25'
C9	35°21'45"	680.00'	419.69'	N45°41'40"E	413.06'
C10	33°54'19"	183.00'	108.29'	S60°55'38"W	106.72'
C11	33°54'19"	117.00'	69.24'	N60°55'38"E	68.23'
C12	10°33'27"	1333.00'	245.62'	N84°54'04"W	245.27'

SEE SHEET 2 & 3 FOR ADDITIONAL NOTES AND DETAILS SEE SHEET 3 FOR LEGEND

	LOT AREA TABLE				
LOT # AREA (SF) AREA (ACRES)					
1	1 87124.25 2.00				
2	2185793.73	50.18			

C.S.M. NO	D
DOC. NO	
VOL.	PAGE



SURVEYED FOR: Village of New Glarus P.O. Box 399 319 2nd Street New Glarus, WI 53574

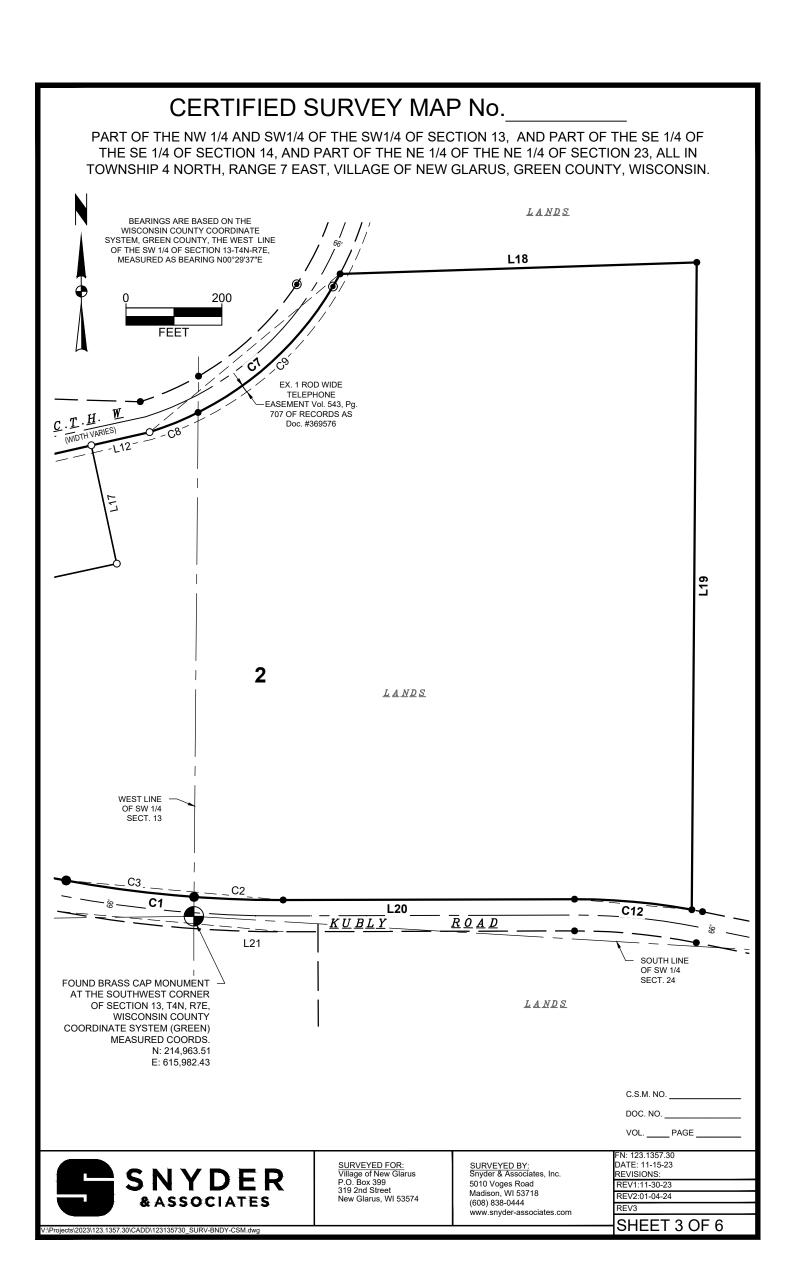
SURVEYED BY: Snyder & Associates, Inc. 5010 Voges Road Madison, WI 53718 (608) 838-0444 www.snyder-associates.com FN: 123.1357.30 DATE: 11-15-23 REVISIONS: REV1:11-30-23 REV2:01-04-24 REV3 SHEET 1 OF 6

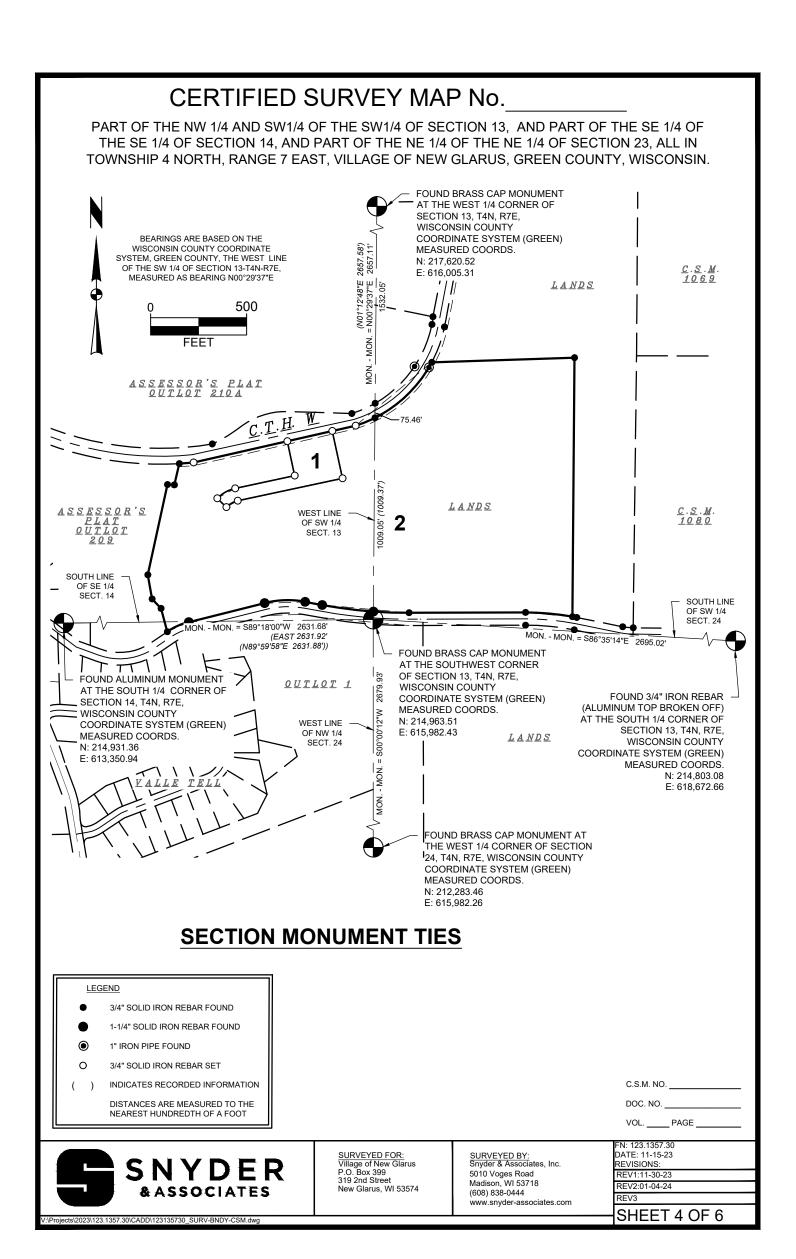
:\Projects\2023\123.1357.30\CADD\123135730_SURV-BNDY-CSM.dwg

CERTIFIED SURVEY MAP No. PART OF THE NW 1/4 AND SW1/4 OF THE SW1/4 OF SECTION 13, AND PART OF THE SE 1/4 OF THE SE 1/4 OF SECTION 14, AND PART OF THE NE 1/4 OF THE NE 1/4 OF SECTION 23, ALL IN TOWNSHIP 4 NORTH, RANGE 7 EAST, VILLAGE OF NEW GLARUS, GREEN COUNTY, WISCONSIN. BEARINGS ARE BASED ON THE WISCONSIN COUNTY COORDINATE SYSTEM, GREEN COUNTY, THE WEST LINE OF THE SW 1/4 OF SECTION 13-T4N-R7E, MEASURED AS BEARING N00°29'37"E 200 (HIGHWAY CONVEYANCE 161, Pg. 381) Doc. No. 192449, Vol. FEET .<u>H</u>. (WIDTH VARIES 82.5 C6 1 EX. 1 ROD WIDE TELEPHONE EASEMENT Vol. 543, Pg 707 OF RECORDS AS Doc. #369576 LANDS L16 2 WEST LINE LANDS OF SW 1/4 SECT. 13 5 C₂ ROAD KUBLY FOUND BRASS CAP MONUMENT L21 AT THE SOUTHWEST CORNER OF SECTION 13, T4N, R7E, WISCONSIN COUNTY OUTLOT 1 COORDINATE SYSTEM (GREEN) MEASURED COORDS WEST LINE OF NW 1/4 $\underline{V} \; \underline{A} \; \underline{L} \; \underline{L} \; \underline{E}$ TELE: 615.982.43 SECT. 24 NOTES: This Certified Survey Map is affected by an Easement to Wisconsin Power and Light Company, dated July 25, 1936 and recorded in the Green County Register of Deeds office August 7, 1936 in Volume 8 of misc. on page 390 as Document No. 146338A. 2. This Certified Survey Map is affected by Conveyance of Lands for Highway Purposes, instrument dated April 26, 1956 and recorded in the Green County Register of Deeds office April 27, 1956 in Volume 161 of records on page 381 as Document No. 192449. 3. This Certified Survey Map is affected by an Easement to Mount Vernon Telephone Company, by instrument dated June 14, 1967 and recorded in the Green County Register of Deeds office June 22, 1967 in Volume 210 of records on page 104 as Document No. 222079. This Certified Survey Map is affected by an Individual Conveyance of Easement to Mt. Vernon Telephone Company, by instrument dated August 28, 1996 and recorded in the Green County Register of Deeds office September 25, 1996 in Volume 543 of records on page 707 as Document No. 369576. C.S.M. NO. This Certified Survey Map is affected by Affidavit of Ordinance from the Town of New Glarus, by DOC. NO. instrument dated September 20, 2006 and recorded in the Green County Register of Deeds office January 9, 2007 in Volume 993 of records on page 340 as Document No. 491696. FN: 123.1357.30 DATE: 11-15-23 SURVEYED FOR: Village of New Glarus P.O. Box 399 319 2nd Street New Glarus, WI 53574 SURVEYED BY: Snyder & Associa SNYDER 5010 Voges Road Madison, WI 53718 REV1:11-30-23 REV2:01-04-24 & ASSOCIATES (608) 838-0444

snyder-associates.com

SHEET 2 OF 6





CERTIFIED SURVEY MAP No._____

PART OF THE NW 1/4 AND SW1/4 OF THE SW1/4 OF SECTION 13, AND PART OF THE SE 1/4 OF THE SE 1/4 OF SECTION 14, AND PART OF THE NE 1/4 OF THE NE 1/4 OF SECTION 23, ALL IN TOWNSHIP 4 NORTH, RANGE 7 EAST, VILLAGE OF NEW GLARUS, GREEN COUNTY, WISCONSIN.

OWNER'S CERTIFICATE			
SUGAR RIVER VIEW, LLC, as owner(s), doe divided, mapped and dedicated as represented on the submitted to the Village of New Glarus for approval.	he map hereon. I further certify that this	Certified Survey map is r	equired by s. 236.34 to be
SUGAR RIVER VIEW, LLC			
By:(Authorized Representative, Title)	Dated:	_	
State of Wisconsin)			
)ss. County of Dane)			
Personally came before me this day of, the sole members and acknowledged the same.	, 2023, the abor of SUGAR RIVER VIEW, LLC, to me	ve named known to be the persons	, as who executed the foregoing
istanient and asiatowicaged the same.	My Commission expires:		
Notary Public, State of Wisconsin	wy Commission expires		
CONSENT OF MORTGAGEE			
, a banking association he above described land, does hereby consent to the and does hereby consent to the Owner's Certificate.			
N WITNESS WHEREOF, the said		ned by	, its(title)
at, Wisconsin, on this	_ day of, 20		
Ву:	-		
, (Title)			
State of Wisconsin))ss. County of)			
	00	5.11	
Personally came before me this day of be the persons who executed the foregoing instrume			
acknowledged that they executed the foregoing instr	rument as such officers as the deed of s	said banking association,	by its authority.
	ly Commission expires:		
Notary Public, State of Wisconsin			
			C.S.M. NO
			DOC. NO.
			VOL PAGE
	SURVEYED FOR:	SURVEYED BY:	FN: 123.1357.30 DATE: 11-15-23



SURVEYED FOR: Village of New Glarus P.O. Box 399 319 2nd Street New Glarus, WI 53574 SURVEYED BY: Snyder & Associates, Inc. 5010 Voges Road Madison, WI 53718 (608) 838-0444 www.snyder-associates.com FN: 123.1357.30 DATE: 11-15-23 REVISIONS: REV1:11-30-23 REV2:01-04-24 REV3

SHEET 5 OF 6

CERTIFIED SURVEY MAP No.

PART OF THE NW 1/4 AND SW1/4 OF THE SW1/4 OF SECTION 13, AND PART OF THE SE 1/4 OF THE SE 1/4 OF SECTION 14, AND PART OF THE NE 1/4 OF THE NE 1/4 OF SECTION 23, ALL IN TOWNSHIP 4 NORTH, RANGE 7 EAST, VILLAGE OF NEW GLARUS, GREEN COUNTY, WISCONSIN.

SURVEYOR'S CERTIFICATE

I, Adam R. Gross, Professional Land Surveyor, hereby certify: that in full compliance with the provisions of Chapter 236 of the Wisconsin Statutes and the Land Division Ordinances of the Village of New Glarus and under the direction of SUGAR RIVER VIEW, LLC, as owner of said land, I have surveyed, divided and mapped this Certified Survey Map; that such Certified Survey Map correctly represents all exterior boundaries and the subdivision of the land surveyed; and that this land is more fully described as follows:

Part of the Northwest Quarter and the Southwest Quarter of Section 13, and part of the Southeast Quarter of the Southeast Quarter of Section 14, and part of the Northeast Quarter of the Northeast Quarter of Section 23, all in Township 4 North, Range 7 East, Village of New Glarus, Dane County, Wisconsin, more fully described as follows:

Commencing at the Southwest corner of said Section 13, thence N00°29'37"E along the West line of the Southwest Quarter of said Section 13 to the northerly right of way line of Kubly Road, the point of beginning and a point of curvature; thence along said northerly right of way line and the arc of a curve to the right through a central angle of 06°14'23", an arc length of 268.66 feet, a radius of 2467.00 feet and a chord bearing N82°41'30"W, 268.53 feet; thence continuing along said northerly right of way line, N79°39'41"W, 90.39 feet to a point of curvature; thence continuing along said northerly right of way line and the arc of a curve to the left through a central angle of 24°24'19", an arc length of 212.98 feet, a radius of 500.00 feet and a chord bearing S88°08'36"W, 211.37 feet; thence continuing along said northerly right of way line, S75°56'26"W, 407.02 feet to a point of curvature; thence continuing along said northerly right of way line and the arc of a curve to the left through a central angle of 20°04'40", an arc length of 122.65 feet, a radius of 350.00 feet and a chord bearing S65°54'07"W, 122.02 feet; thence N15°13'26"W, 125.83 feet; thence N43°26'10"W, 68.09 feet; thence N09°55'14"W, 127.12 feet; thence N12°16'43"E, 481.65 feet; thence S86°48'18"E, 35.78 feet; thence N12°59'04"E, 113.60 feet to the southerly right of way line of C.T.H. W and a point of curvature; thence along said southerly right of way line and the arc of a curve to the left through a central angle of 02°30'34", an arc length of 74.95 feet, a radius of 1711.25 feet and a chord bearing N85°28'41"E, 74.94 feet; thence continuing along said southerly right of way line N77°11'02"E, 865.08 feet to a point of curvature; thence continuing along said southerly right of way line and the arc of a curve to the left through a central angle of 44°34'40", an arc length of 529.06 feet, a radius of 680.00 feet and a chord bearing N50°18'08"E, 515.81 feet; thence N88°08'44"E, 743.49 feet; thence S00°26'24"W, 1348.26 feet to the northerly right of way line of Kubly Road and a point of curvature; thence along said northerly right of way line and the arc of a curve to the left through a central angle of 10°33'27", an arc length of 245.62 feet, a radius of 1333.00 and a chord bearing N84°54'04"W, 245.27 feet; thence continuing along said northerly right of way line, S89°50'04"W, 606.96 feet to a point of curvature; thence continuing along said northerly right of way line and the arc of a curve to the right through a central angle of 04°19'06", an arc length of 185.94 feet, a radius of 2467.00 feet and a chord bearing N87°58'15"W, 185.89 feet to the point of beginning. This description contains approximately 2,272,918 square feet or 52.1790

Signed: Adam R. Gross, P.L.S. No. 3017 Snyder & Associates, Inc. 5010 Voges Road Madison, WI 53718 608-838-0444 agross@snyder-associates.com			
VILLAGE OF NEW GLARUS APPROVAL CERTIFICATION	_		
I,, being the duly appointed, qualified, hereby certify that this Certified Survey Map complies with the Village 0 day of, 2023.	and acting clerk of Ordinances and app	the Village of Nev proval is granted a	v Glarus, Green County do and effective on the
By: Date:			
REGISTER OF DEEDS CERTIFICATE			
Received for recording this day of	, 2023, at	o'clockr	m. and recorded in Volume
of Certified Survey Maps on pages		_, as Doc. No	
Kristi Chlebowski, Dane County Register of Deeds			C.S.M. NO
			DOC. NO
			VOL PAGE



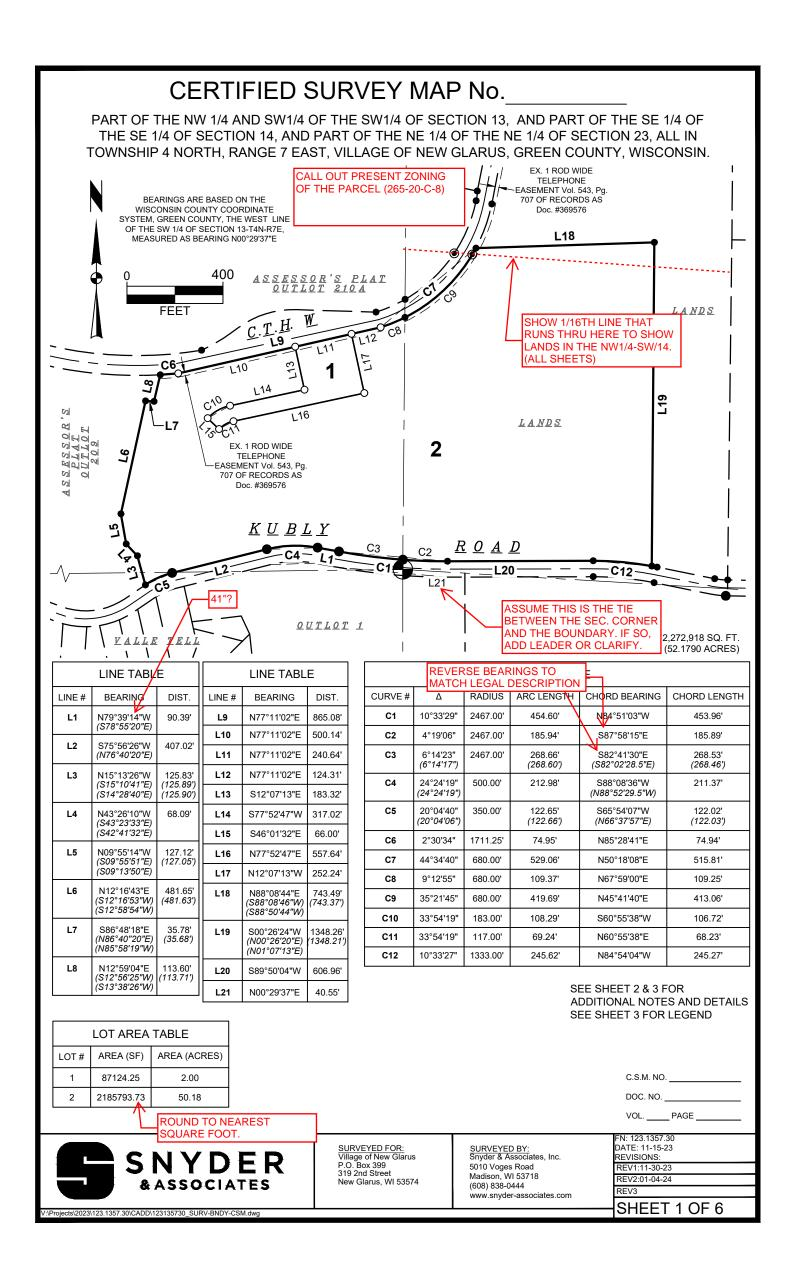
SURVEYED FOR: Village of New Glarus P.O. Box 399 319 2nd Street New Glarus, WI 53574

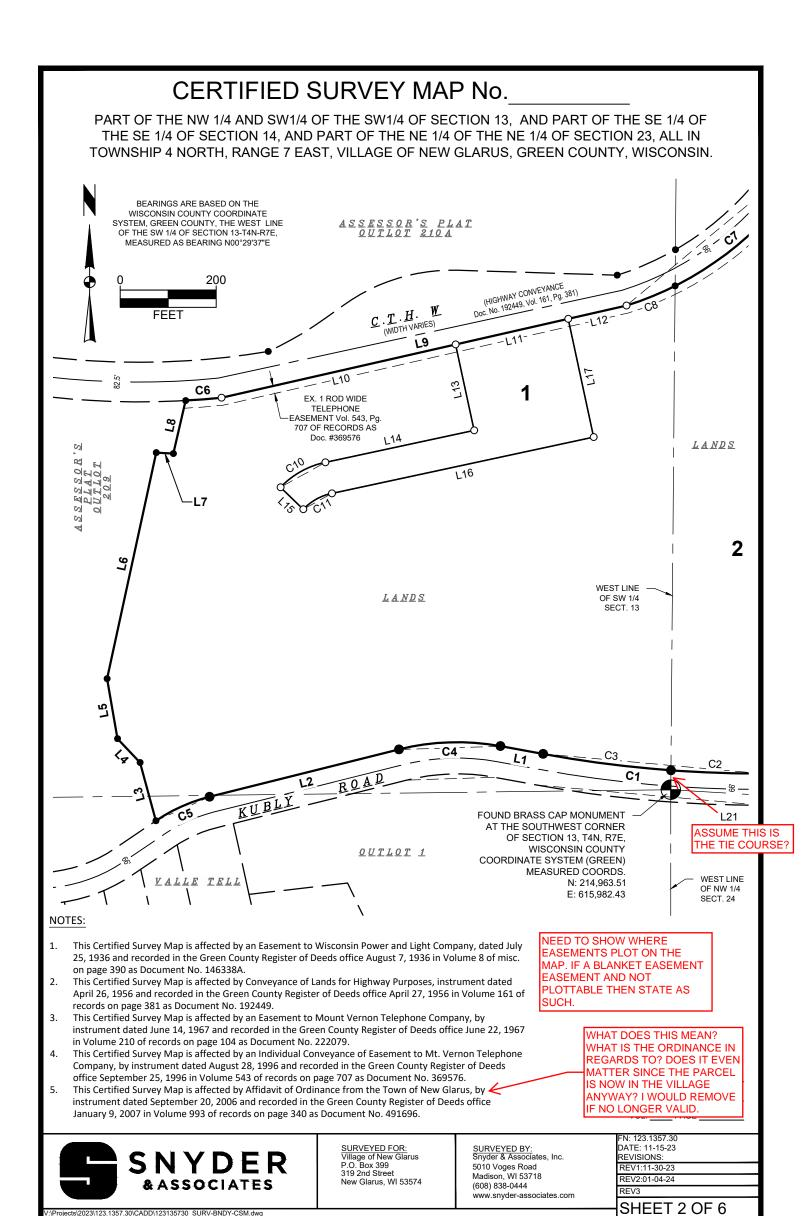
SURVEYED BY: Snyder & Associates, Inc. 5010 Voges Road Madison, WI 53718 (608) 838-0444 www.snyder-associates.com FN: 123.1357.30 DATE: 11-15-23 REVISIONS: REVI:11-30-23 REV2:01-04-24 REV3


SHEET 6 OF 6


Dated this

____ day of ______, 20__









CERTIFIED SURVEY MAP No._____

PART OF THE NW 1/4 AND SW1/4 OF THE SW1/4 OF SECTION 13, AND PART OF THE SE 1/4 OF THE SE 1/4 OF SECTION 14, AND PART OF THE NE 1/4 OF THE NE 1/4 OF SECTION 23, ALL IN TOWNSHIP 4 NORTH, RANGE 7 EAST, VILLAGE OF NEW GLARUS, GREEN COUNTY, WISCONSIN.

OWNER'S CERTIFICATE			
SUGAR RIVER VIEW, LLC, as owner(s), doe divided, mapped and dedicated as represented on the submitted to the Village of New Glarus for approval.	he map hereon. I further certify that this	Certified Survey map is r	equired by s. 236.34 to be
SUGAR RIVER VIEW, LLC			
By:(Authorized Representative, Title)	Dated:	_	
State of Wisconsin)			
)ss. County of Dane)			
Personally came before me this day of, the sole members and acknowledged the same.	, 2023, the abor of SUGAR RIVER VIEW, LLC, to me	ve named known to be the persons	, as who executed the foregoing
istanient and asiatowicaged the same.	My Commission expires:		
Notary Public, State of Wisconsin	wy Commission expires		
CONSENT OF MORTGAGEE			
, a banking association he above described land, does hereby consent to the and does hereby consent to the Owner's Certificate.			
N WITNESS WHEREOF, the said		ned by	, its(title)
at, Wisconsin, on this	_ day of, 20		
Ву:	-		
, (Title)			
State of Wisconsin))ss. County of)			
	00	5.11	
Personally came before me this day of be the persons who executed the foregoing instrume			
acknowledged that they executed the foregoing instr	rument as such officers as the deed of s	said banking association,	by its authority.
	ly Commission expires:		
Notary Public, State of Wisconsin			
			C.S.M. NO
			DOC. NO.
			VOL PAGE
	SURVEYED FOR:	SURVEYED BY:	FN: 123.1357.30 DATE: 11-15-23



SURVEYED FOR: Village of New Glarus P.O. Box 399 319 2nd Street New Glarus, WI 53574 SURVEYED BY: Snyder & Associates, Inc. 5010 Voges Road Madison, WI 53718 (608) 838-0444 www.snyder-associates.com FN: 123.1357.30 DATE: 11-15-23 REVISIONS: REV1:11-30-23 REV2:01-04-24 REV3

SHEET 5 OF 6

CERTIFIED SURVEY MAP No. PART OF THE NW 1/4 AND SW1/4 OF THE SW1/4 OF SECTION 13, AND PART OF THE SE 1/4 OF THE SE 1/4 OF SECTION 14, AND PART OF THE NE 1/4 OF THE NE 1/4 OF SECTION 23, ALL IN TOWNSHIP 4 NORTH, RANGE 7 EAST, VILLAGE OF NEW GLARUS, GREEN COUNTY, WISCONSIN. OF THE SW1/4 SURVEYOR'S CERTIFICATE I, Adam R. Gross, Professional Land Surveyor, hereby certify: that in full compliance with the provisions of Chapter 236 of the Wisconsin Statutes and the Land Division Ordinances of the Village of New Glarus and under the direction of SUGAR RIVER VIEW, LLC, as owner of said land, I have surveyed, divided and mapped his Certified Survey Map; that such Certified Survey Map correctly represents all exterior boundaries and the subdivision of the land surveyed; and that this land is more fully described as follows: Part of the Northwest Quarter and the Southwest Quarter of Section 13, and part of the Southeast Quarter of the Southeast Quarter of Section 14, and part of the Northeast Quarter of the Northeast Quarter of Section 23, all in Township 4 North, Range 7 East, Village of New Glarus, Dane County, Wisconsin, more fully described as follows:—DISTANCE? Village of New Glarus, Dane County, Wisconsin, more fully described as follows: Commencing at the Southwest corner of said Section 13, thence N00°29'37"E along the West line of the Southwest Quarter of said Section 13 to the northerly right of way line of Kubly Road, the point of beginning and a point of curvature; thence along said northerly right of way line and the arc of a curve to the right through a central angle of 06°14'23", an arc length of 268.66 feet, a radius of 2467.00 feet and a chord bearing N82°41'30"W, 268.53 feet; thence continuing along said northerly right of way line, N79°39'41"W, 90.39 feet to a point of curvature; thence continuing along said northerly right of way line and the arc of a curve to the left through a central angle of 24°24'19", an arc length of 212.98 feet, a radius of 500.00 feet and a chord bearing S88°08'36"W, 211.37 feet; thence continuing along said northerly right of way line, S75°56'26"W, 407.02 feet to a point of curvature; thence continuing along said northerly right of way line and the arc of a curve to the left through a central angle of 20°04'40", an arc length of 122.65 feet, a radius of 350.00 feet and a chord bearing S65°54'07"W, 122.02 feet; thence N15°13'26"W, 125.83 feet; thence N43°26'10"W, 68.09 feet; thence N09°55'14"W, 127.12 feet; thence N12°16'43"E, 481.65 feet; thence S86°48'18"E, 35.78 feet; thence N12°59'04"E, 113.60 feet to the southerly right of way line of C.T.H. W and a point of curvature; thence along said southerly right of way line and the arc of a curve to the left through a central angle of 02°30'34", an arc length of 74.95 feet, a radius of 1711.25 feet and a chord bearing N85°28'41"E, 74.94 feet; thence continuing along said southerly right of way line N77°11'02"E, 865.08 feet to a point of curvature; thence continuing along said southerly right of way line and the arc of a curve to the left through a central angle of 44°34'40", an arc length of 529.06 feet, a radius of 680.00 feet and a chord bearing N50°18'08"E, 515.81 feet; thence N88°08'44"E, 743.49 feet; thence S00°26'24"W, 1348.26 feet to the northerly right of way line of Kubly Road and a point of curvature; thence along said northerly right of way line and the arc of a curve to the left through a central angle of 10°33'27", an arc length of 245.62 feet, a radius of 1333.00 and a chord bearing N84°54'04"W, 245.27 feet; thence continuing along said northerly right of way line, S89°50'04"W, 606.96 feet to a point of curvature; thence continuing along said northerly right of way line and the arc of a curve to the right through a central angle of 04°19'06", an arc length of 185.94 feet, a radius of 2467.00 feet and a chord bearing N87°58'15"W, 185.89 feet to the point of beginning. This description contains approximately 2,272,918 square feet or 52.1790 Dated this ____ day of ______, 20__ Signed: Adam R. Gross, P.L.S. No. 3017 Snyder & Associates, Inc. 5010 Voges Road Madison, WI 53718 608-838-0444 agross@snyder-associates.com VILLAGE OF NEW GLARUS APPROVAL CERTIFICATE: I, _____, being the duly appointed, qualified, and acting clerk of the Village of New Glarus, Green County do hereby certify that this Certified Survey Map complies with the Village Ordinances and approval is granted and effective on the ____ day of Date:____ Kelsey Jenson, Clerk-Treasurer, Village of New Glarus REGISTER OF DEEDS CERTIFICATE Received for recording this ___ __day of ______, 2023, at ______ o'clock ___.m. and recorded in Volume __ of Certified Survey Maps on pages ___



Kristi Chlebowski, Dane County Register of Deeds

SURVEYED FOR: Village of New Glarus P.O. Box 399 319 2nd Street New Glarus, WI 53574

SURVEYED BY: Snyder & Associates, Inc. 5010 Voges Road Madison, WI 53718 (608) 838-0444 www.snyder-associates.com FN: 123.1357.30 DATE: 11-15-23 REVISIONS: REV1:11-30-23 REV2:01-04-24 REV3 SHEET 6 OF 6

C.S.M. NO.

VOL. ____ PAGE _